

519.27+/- Acres Row Crop & Orchard Development Nicolaus, CA





www.CharterFarmRealty.com (530) 666-7000

Property Presented By Charter Farm Realty | www.charterfarmrealty.com | (530) 666-7000 | CalBRE 01512493



519.27+/- Acres Row Crop & Orchard Development Nicolaus, CA

Property Information


Location:	From Highway 99 North of Sacramento, CA go West on W. Cattlet Road for 4.0 miles. The property is on the north side of the road. It's shown by appointment only! DO NOT TRESPASS!		
APN#:	Sutter County APN#'s: 033-050-005 & 033-050-003		
Row Crop Farm:	There are 499.68+/- plantable acres that have been rotated with various row crops in previous years. Nearby neighbors have converted their row crop farms into almond & walnut, and pistachio orchards on similar soils. The property is versatile. It's suitable for a number of permanent crops as well as rice & row crops.		
Soils:	The entire farm is comprised of primarily Class II Soils. Please review the attached soils map for more information.		
Water:	The farm has riparian water rights out of the feather river. There is a water diversion license that goes with the sale of this farm. In addition to the river water there are 2 irrigation wells on the property. This is one of the most water secure farms in California.		
Leases:	There are no leases on the subject property that extend past the 2023 growing season		
Oil, Gas & Mineral Rights:	The oil, gas, and mineral rights on the subject property owned by the seller will transfer to the buyer at the close of escrow.		



519.27+/- Acres Row Crop & Orchard Development Nicolaus, CA

Property Information

Taxes:	The property is NOT enrolled in the Williamson Act. The property taxes will be a little over 1% of the purchase price at the close of escrow.
Price:	\$9,346,860
Terms:	Cash at the close of escrow
Comments:	Versatile Sutter County Row Crop Farm! This property could be farmed to rice, row crops, or permanent tree crops. It has great water rights and is in a great location. It's close to Sacramento along a paved county road. Please call Charter Realty for more info!





519.27+/- Acres Row Crop & Orchard Development Nicolaus, CA

2023 Corn Crop



Feather River Pump



CHARTER REALTY www.CharterFarmRealty.com (530) 666-7000

519.27+/- Acres Row Crop & Orchard Development Nicolaus, CA



Irrigation Well



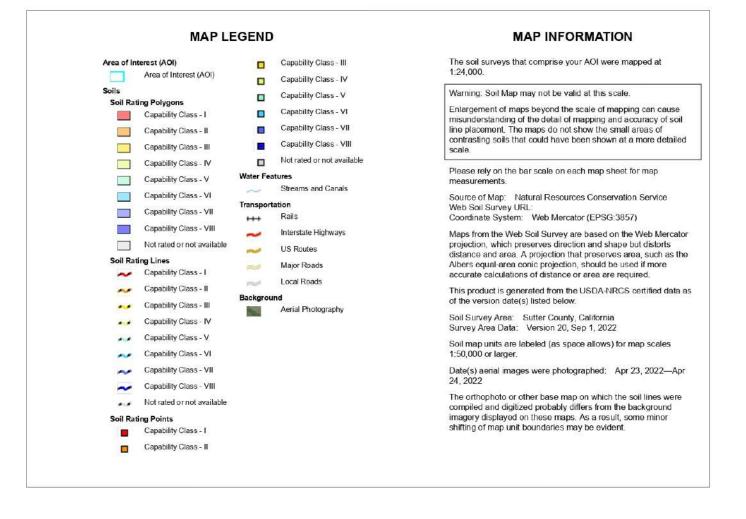
519.27+/- Acres Row Crop & Orchard Development



519.27+/- Acres Row Crop & Orchard Development Nicolaus, CA



Irrigated Capability Class—Sutter County, California (Nicholas 519 Soils)





Natural Resources Conservation Service Web Soil Survey National Cooperative Soil Survey 8/24/2023 Page 2 of 5



519.27+/- Acres Row Crop & Orchard Development Nicolaus, CA

Map unit symbol	Map unit name	Rating	Acres in AOI	Percent of AOI
117	Columbia fine sandy loam, 0 to 2 percent slopes, MLRA 17	2	105.1	20.3%
144	Nueva Ioam, 0 to 1 percent	2	267.4	51.7%
167	Shanghai silty clay Ioam, 0 to 2 percent slopes	2	60.8	11.7%
175	Yuvas loam, 0 to 2 percent slopes	4	84.2	16.3%
Totals for Area of Interest			517.4	100.0%



519.27+/- Acres Row Crop & Orchard Development Nicolaus, CA

Description

Land capability classification shows, in a general way, the suitability of soils for most kinds of field crops. Crops that require special management are excluded. The soils are grouped according to their limitations for field crops, the risk of damage if they are used for crops, and the way they respond to management. The criteria used in grouping the soils do not include major and generally expensive landforming that would change slope, depth, or other characteristics of the soils, nor do they include possible but unlikely major reclamation projects. Capability classification is not a substitute for interpretations that show suitability and limitations of groups of soils for rangeland, for woodland, or for engineering purposes.

In the capability system, soils are generally grouped at three levels-capability class, subclass, and unit. Only class and subclass are included in this data set.

Capability classes, the broadest groups, are designated by the numbers 1 through 8. The numbers indicate progressively greater limitations and narrower choices for practical use. The classes are defined as follows:

Class 1 soils have few limitations that restrict their use.

Class 2 soils have moderate limitations that reduce the choice of plants or that require moderate conservation practices.

Class 3 soils have severe limitations that reduce the choice of plants or that require special conservation practices, or both.

Class 4 soils have very severe limitations that reduce the choice of plants or that require very careful management, or both.

Class 5 soils are subject to little or no erosion but have other limitations, impractical to remove, that restrict their use mainly to pasture, rangeland, forestland, or wildlife habitat.

Class 6 soils have severe limitations that make them generally unsuitable for cultivation and that restrict their use mainly to pasture, rangeland, forestland, or wildlife habitat.

Class 7 soils have very severe limitations that make them unsuitable for cultivation and that restrict their use mainly to grazing, forestland, or wildlife habitat.

Class 8 soils and miscellaneous areas have limitations that preclude commercial plant production and that restrict their use to recreational purposes, wildlife habitat, watershed, or esthetic purposes.

Rating Options

Aggregation Method: Dominant Condition

49250

519.27+/- Acres Row Crop & Orchard Development Nicolaus, CA

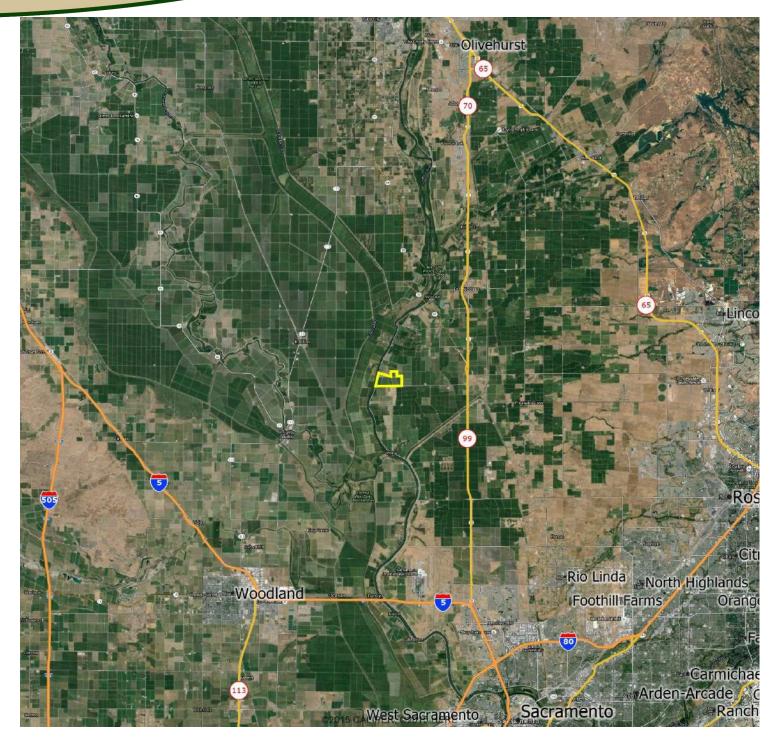




Property Presented By Charter Farm Realty | www.charterfarmrealty.com | (530) 666-7000 | CalBRE 01512493

CHARTER REALTY www.CharterFarmRealty.com (530) 666-7000

519.27+/- Acres Row Crop & Orchard Development Nicolaus, CA



Property Presented By Charter Farm Realty | www.charterfarmrealty.com | (530) 666-7000 | CalBRE 01512493